

PLAYGROUND SIZE:

2.0 ACRES

MINIMUM REQUIREMENTS FOR PARKING LOT PER ITE PARKING GENERATION MANUAL 3RD **EDITION**:

TOTAL NUMBER OF SPACES: 30 SPACES

TOTAL NUMBER OF HANDICAP ACCESSIBLE SPACES: 2 SPACES

EXISTING PARKING LOT:

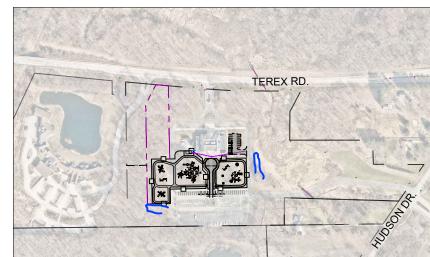
TOTAL NUMBER OF SPACES: 198 SPACES

TOTAL NUMBER OF HANDICAP ACCESSIBLE SPACES: 6 SPACES

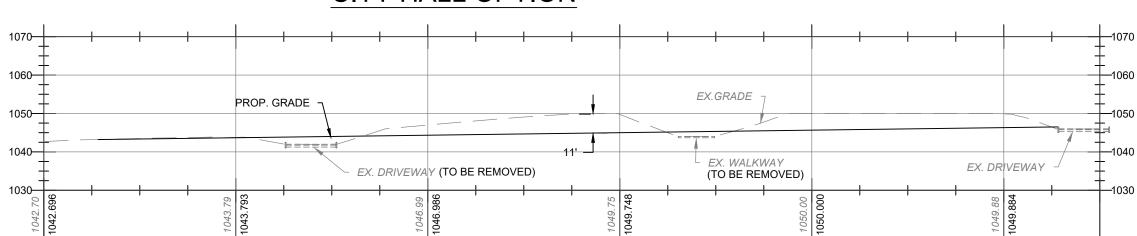
TOTAL NUMBER OF NON-HANDICAP ACCESSIBLE SPACES: 192 SPACES

- 1. PROPOSED FENCING, PLAYGROUND EQUIPMENT, PLAYGROUND SURFACES, AND WALKING TRAILS WITHIN FENCED IN AREA ARE SHOWN FOR CONCEPTUAL PURPOSES ONLY AND ARE NOT INCLUDED IN ESTIMATES.
- PROPOSED TURNAROUND AND FUTURE PARKING EXPANSION TO BE PAID BY CITY ROAD PROGRAM 430 ACCOUNT. THEY ARE NOT INCLUDED IN COST ESTIMATE FOR PLAYGROUND.

STORM MANAGEMENT AND WATER QUALITY AREA



SITE VICINITY MAP



SECTION A - A

SCALE 1" = 50' VERTICAL SCALE 1" = 25'




HUDSON

SCALE IN FEET

CITY OF HUDSON ENGINEERING DEPARTMENT 1140 TEREX ROAD HUDSON, OH 44236 (330)-342-1770

INCLUSIVE PLAYGROUND EXHIBIT



CITY HALL EXHIBIT

XXX
XXX
ĺ

SHEET 4 OF 4