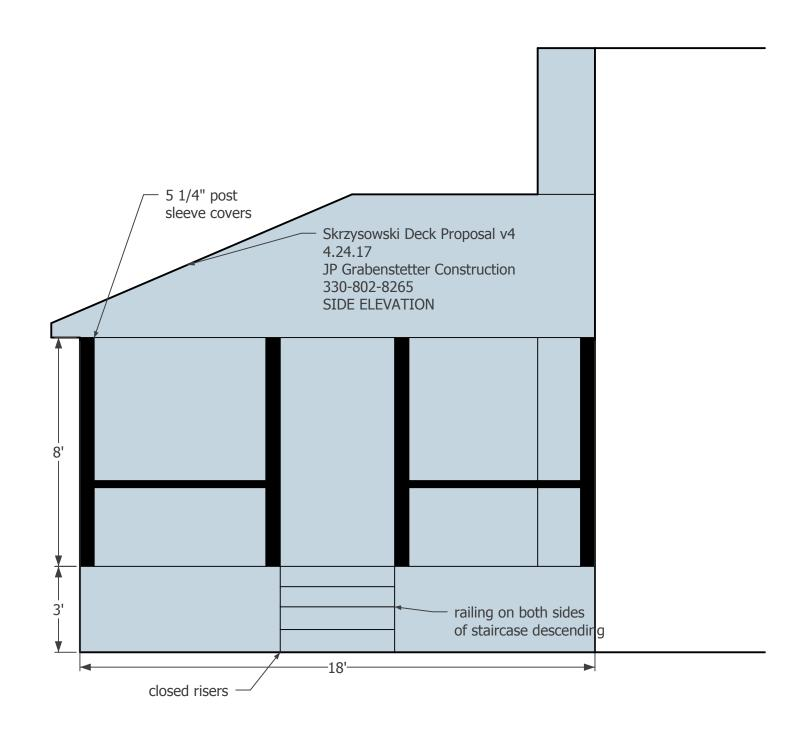
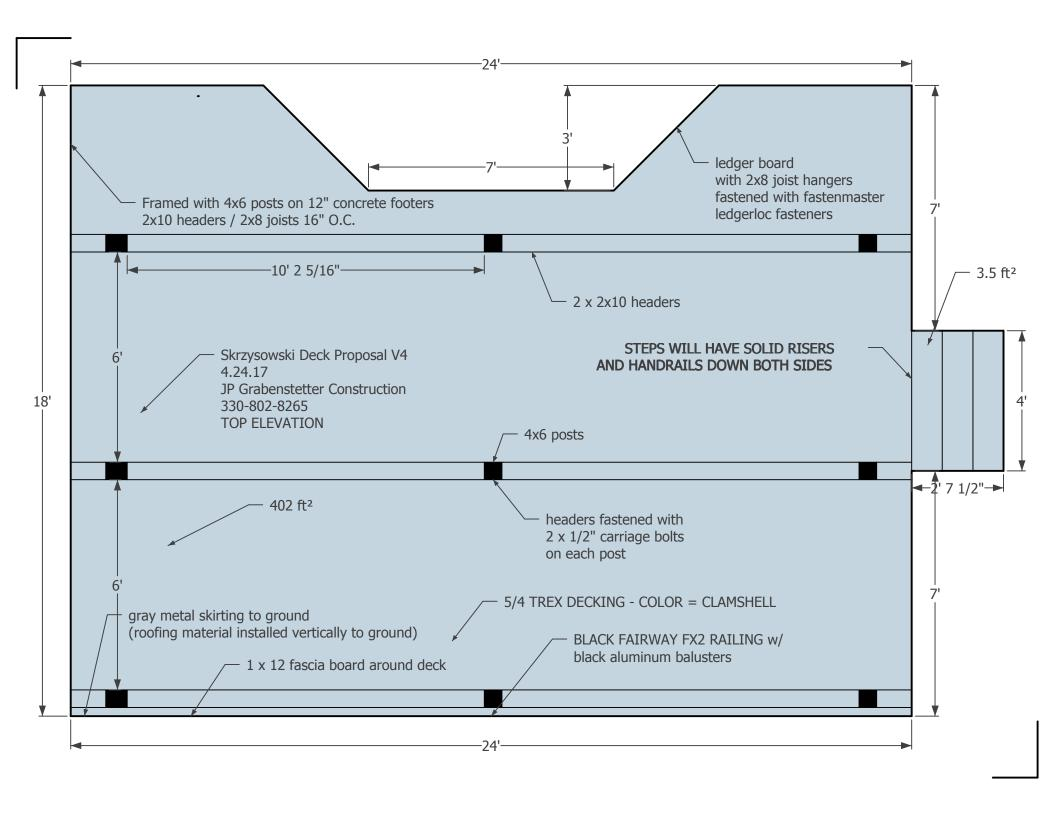
APPROVED: STAFF APPROVAL  APPROVED: STAFF APPROVAL  APPROVED: DIGHERING DEPT. APPROVAL  APPROVED: LINESCAPE TRESHECT APPROVAL  DATE  OWNER: ADDRESS: PHONE:  ADDRESS: PHONE:  ADDRESS: PHONE:  ADDRESS: PHONE:  ADDRESS: PHONE:  NOT FOCK DEET OF DEPT. APPROVAL  APPROVAD APPROVAL  ***PROVAD OF SUBJUSTS 97/98 BEEV. = 1008.37  ***PRECOMMARK BENT DEPT. APPROVAL  AND PROVAD OF SUBJUSTS 97/98 BEEV. = 1008.47  ***PRECOMMARK WITH THE CURB BRADES, IN FRONT OF SUBJUST OF SUBJUST OF SUBJUST SUBJUST OF SUBJUST SU	BITTAL SITE RENCHMARK. SIMMIT COUNTY GEOGRIC MOMBMENT HU 118 STATE PLAN COORDINATE N 572,745,640 E 2250,972,841	STAN LUCH E # STAN WAS PREPARED BY ME AND IS CORRECT TO METAL AND IS CORRECT T
CC. 20  Find 200 07  Find 200 0	THE SES BETT OF HUDSON LANDSCAPING FER CITY OF HUDSON LANDSCAPING FER CITY OF HUDSON LANDSCAPING REQUIREMENTS.    HUDSON LANDSCAPING REQUIREMENTS	STAN R. LOCH P.E. 193332 DATE  S425 WAPNER ROAD - SUITE 12 VALLEY VIEW, OHO 44925  440-602-9071  FAX 216-069-0259  ENGINEERING and SURVEYING  OM Engineering - Land Gurveying
10   100	D - PROD 1" HAT COMM  O - PROD 1" HAT COMM	SHEET CONTENT  SITE PLAN FOR PULTE HOMES SUBLOT 98 5690 TIMBERLINE TRAIL IN THE
Rece Salt and the property of	ECTIONS AS  HIGHWOOD COURT  SHOUST'S 'M' HOR OF A  CE OF MATRIAN  CE OF MATRIAN  WE SEE WATER VALUE  WE SUMP PROMP  SAND PROMP	RESERVE AT RIVER OAKS SUBDIVISION PH.2 SITUATED IN THE CITY OF HUDSON COUNTY OF SUMMIT STATE OF OHIO  REVIDING NO. DATE DECORPOIN BY 1 5,74716 ELEVATION CHANGE KEG 2 6,721,76 REVISE PER CITY KEG
TO SEE THE STATE OF THE SEE SEE SEE SEE SEE SEE SEE SEE SEE S	APPRIORED JUL 190  BE ELECTRIC TRIS  CONTROL TO APPRIORED JUL 190  BE ELECTRIC TRIS  CONTROL TO APPRIORED TO APPRIORED TO APPRIOR RETURNING TO APPRIORED TO APPRI	DESTRUCTION OF THE STATE OF THE

Staff Copy

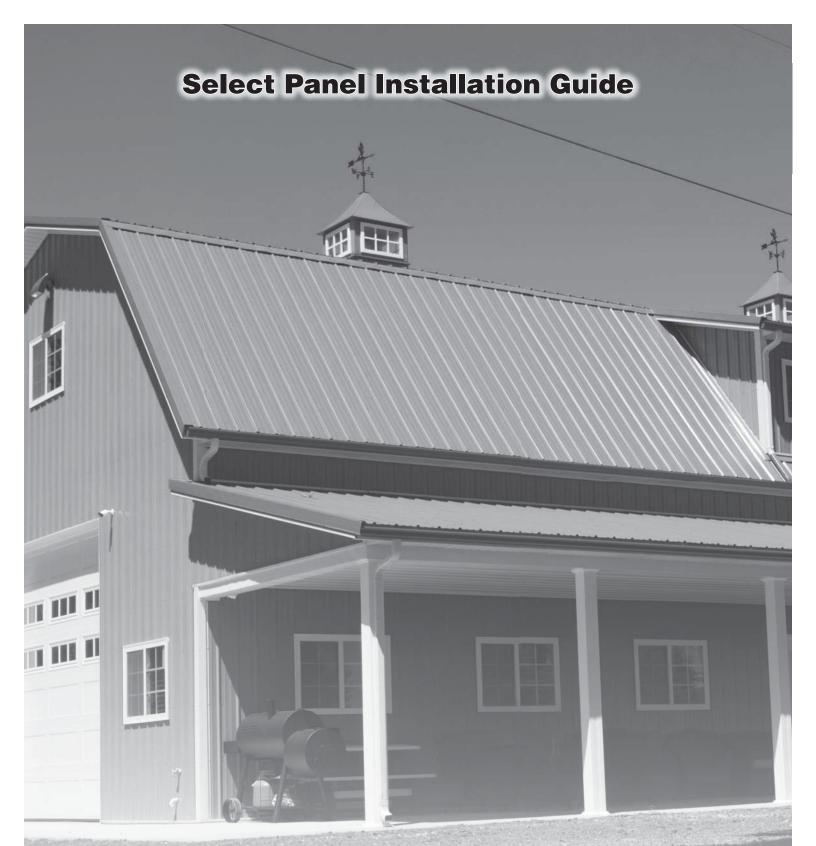
Due 6-30-16













4/24/2017 Gmail - pictures





4/24/2017 Gmail - pictures





Sent from Yahoo Mail on Android [Quoted text hidden]